

Evaluating a Drone Application of VectoBac FG+ in a Duck Club Pond

ABSTRACT: Coachella Valley Mosquito & Vector Control District typically uses granular larvicides with 2.8% Bti. These products are applied to rural water sources by drone at a rate of 10-15 lbs/acre. We performed a field assay to test VectoBac FG+ (6.075% Bti) to see if it would be effective at a lower application rate than other Bti granules. This would allow for fewer refills, reducing treatment time and the amount of product needed. Pre- and post-treatment dip counts of wild larvae and floating sentinel cages containing susceptible, lab-reared Culex tarsalis larvae were used to evaluate product effectiveness and application technique. The application was made on October 28, 2024.

INTRODUCTION:

From October to February, ponds are flooded for duck hunting in the eastern Coachella Valley. These become excellent habitats for rural mosquitoes like *Culex tarsalis*, a local vector of West Nile Virus. Applying larvicides by drone is faster and safer than technicians treating large ponds on foot every week. Due to the drone's limited carrying capacity and battery life, applying products at lower rates can increase efficiency and reduce cost.

OBJECTIVE:

Will VectoBac FG+ effectively reduce mosquito larvae when applied to a duck club pond by drone at 5 lbs/acre?



27-gal bin with two floating larval cages



Removing mesh liner from a sentinel cage to count larvae

MATERIALS:

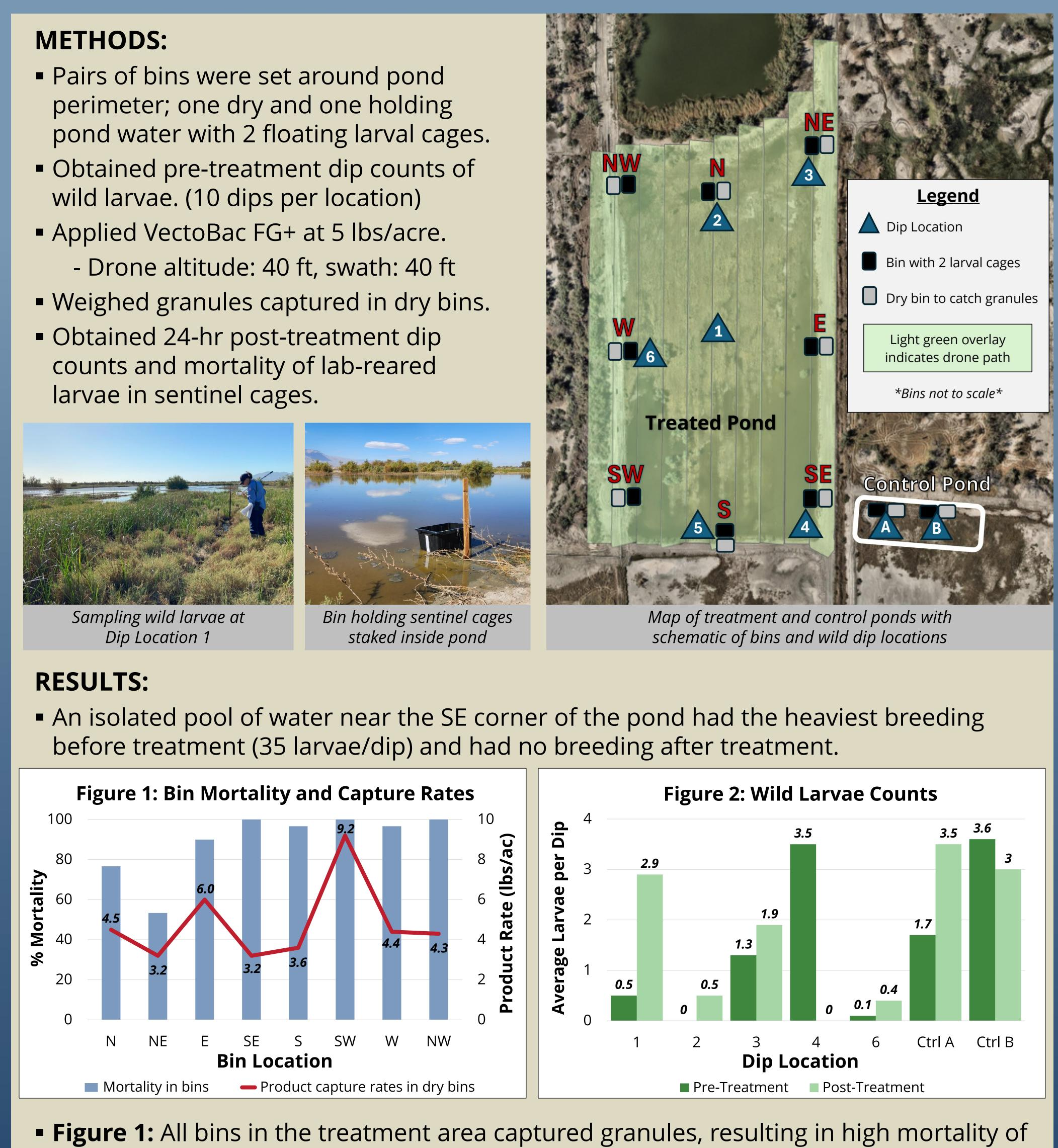
- Drone: Precision Vision 35X by Leading Edge
- 27-gallon bins (open capture area: 3.14 ft²)
- Floating sentinel cages:
- Modified BioQuip emergence cage bottoms
- Screened sides
- Lined with denselywoven polyester mesh
- Insulation foam squares for flotation

Larval sentinel cage

- Susceptible 3rd instar Culex tarsalis (Bakersfield) larvae – 15 per sentinel cage
- Mosquito dipper to collect wild larvae

For further information, contact Alex Echenberg at the Coachella Valley Mosquito and Vector Control District: aechenberg@cvmosquito.org

Alex Echenberg, Kim Y. Hung, Rick Ortiz, Iver Romero, & Jennifer A. Henke Coachella Valley Mosquito & Vector Control District, Indio, CA



- lab-reared larvae. One sentinel cage in the NE bin did not catch granules, causing lower mortality. Untreated control bins had 95% survival. Granule capture rates in dry bins ranged from 3.2 - 9.2 lbs/ac (average 4.8 lbs/acre).
- Figure 2: Wild larvae were not reduced after treatment, except at dip location 4 which included the isolated pool. Location 5 had no larvae before or after treatment.

CONCLUSIONS:



ACKNOWLEDGEMENTS:

Special thanks to Melissa Snelling for raising mosquito larvae, Marco Medel for taking photos, and Rich Everett who graciously allowed us to use Model-A Duck Club. We also thank Joe Iburg and John Holick (Valent BioSciences) and Dino Candito (Azelis) for their technical support.

Based on the product captured in dry bins, the drone applied granules at the desired rate. VectoBac FG+ killed the lab-reared larvae in sentinel cages. Our novel method of placing larval cages in 27-gal bins worked well and will be used again for future field trials.

This application did not reduce wild mosquito larvae in the pond as expected; however, breeding was scant before and after treatment and limited to densely vegetated areas, making it difficult to assess.

VectoBac FG+ must land near mosquito larvae to be effective. We confirmed this by showing high mortality in sentinel cages where granules landed directly, and low mortality in a cage that did not capture any granules.

Areas in pond where wild larvae were found

We saw 100% mortality of wild mosquito larvae in the isolated pool of water which had no vegetation or debris. VectoBac FG+ may be effective at a low rate in smaller water sources that contain fewer obstructions from plants and debris.



Isolated pool where treatment was effective



At the Larval Stage – Identifying and Processing Samples Eric Ortiz, Laboratory Technician, Jennifer A. Henke, M.S., BCE, and Gabriela Perezchica-Harvey, M.S.

INTRODUCTION:

At the Coachella Valley Mosquito and Vector Control District, different departments collaborate in our fight against mosquitoes and the diseases they transmit. Much of that work hinges on the surveillance of mosquitoes, not just as adults, but at the larval stage as well. With our Larval Surveillance Program, Lab staff can narrow down our findings to species, using key characteristics seen under a microscope. This information provides vital information across departments which helps shape our efforts to protect the Coachella Valley.

COLLECTING LARVAL SAMPLES:

The larval sample process begins with Vector Control Technicians who visit up to 50 sites a day. These can range from small French drains, to full 300-acre sites. A certain number of dips are performed and collected in a plastic sample bag, which is tied, labeled, and placed in an iced cooler for transport. The sample is then processed by Lab staff for identification.



Lab staff pour the sample into a pan and use a pipette to collect and place larvae into a petri dish. The petri dish is placed under a microscope to observe key characteristics in which to identify the species. Once completed, the information is entered in the Operations software.







Coachella Valley Mosquito and Vector Control District

LARVAL IDENTIFICATION: Key identifiers attributed to species:

Number and Positioning of Siphon Hair Tufts





Cx. quinquefasciatus

Cx. tarsalis

With *Culex quinquefasciatus* we find 4 hair tufts affixed to the siphon, positioned offset from one another. With *Culex tarsalis* we find 5 hair tufts lined up in a straight row.




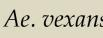
Cx. tarsalis

Pecten Spines along the Siphon



Ae. aegypti

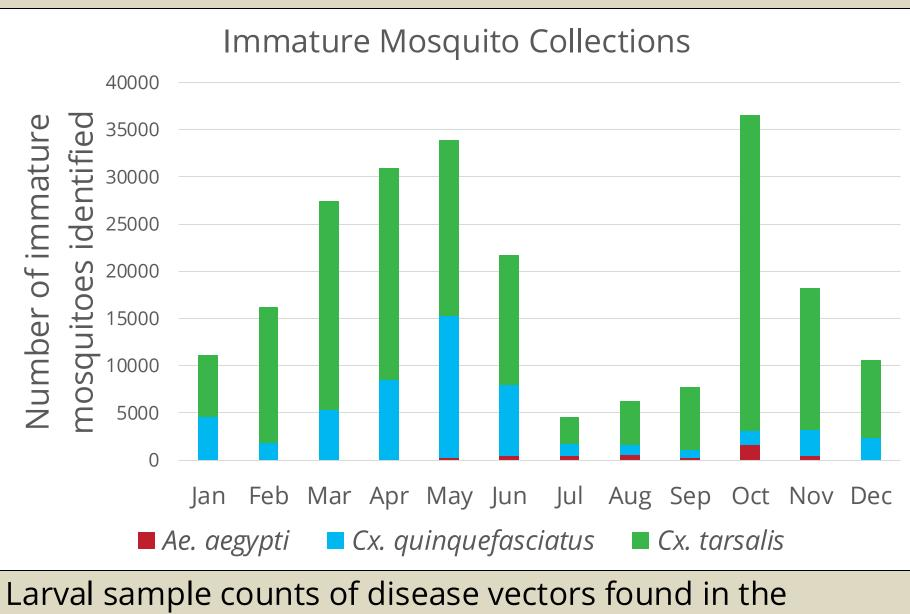




With *Aedes aegypti*, we have the row of pecten spines starting at the base of the siphon. With Aedes vexans, we have a similar row of spines but with a noticeable gap in between one or two of the spines.

Cx. erythrothorax Cx. quinquefasciatus With *Culex erythrothorax,* the siphon is noticeably longer and thin compared to Culex quinquefasciatus and other Culex species.

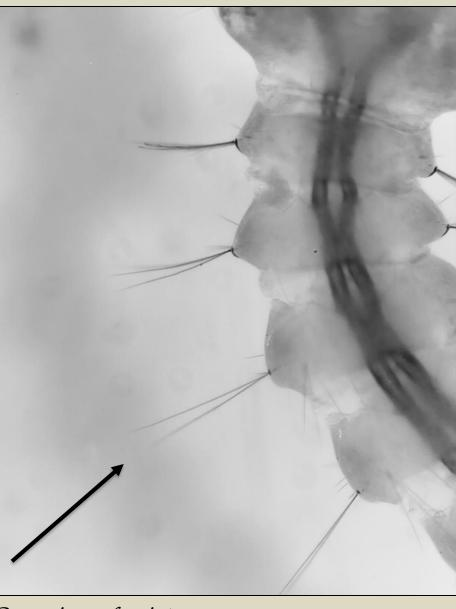
In rare cases of damaged larvae, inspecting the comb scales or hairs on the head can help narrow down the species. Likewise, knowing location, habitat, and even past history can help inform what we have under our microscope. What we find throughout the year varies, and the story it tells is enlightening and incredibly valuable throughout our District.



Coachella Valley in 2024.

For further information, contact Eric Ortiz at the Coachella Valley Mosquito and Vector Control District at eortiz@cvmosquito.org.

Lateral Abdominal Hairs



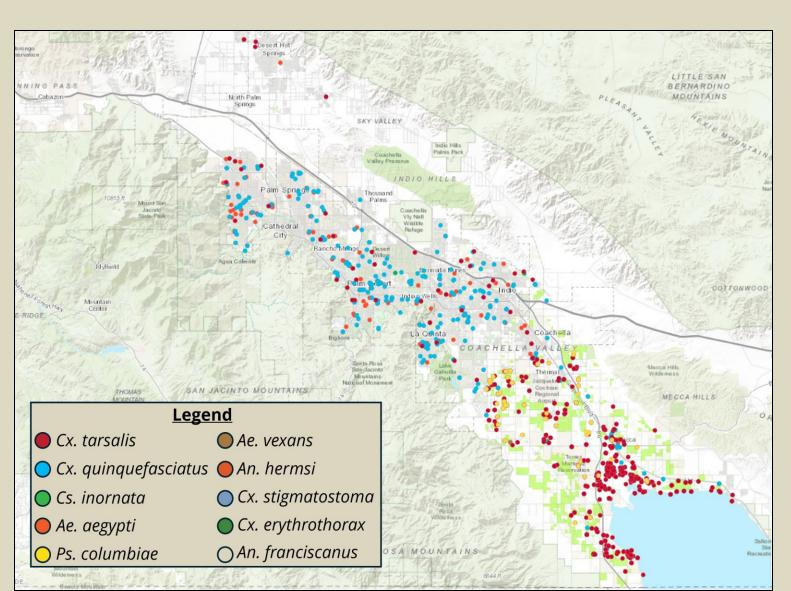
Cx. quinquefasciatus

Located at the 3rd abdominal segment, *Culex tarsalis* has 3 abdominal hairs, whereas *Culex quinquefasciatus* has 2 abdominal hairs.

Shape of the Siphon







Mosquito species sampled throughout the Coachella Valley in 2024.

CONCLUSIONS:

Larval surveillance can establish the species, instar, breeding location, and population density. This information is dispersed throughout departments and used in a variety of ways.

• Ensures that the chemical treatments are used in a safe and efficient way, and in a financially responsible manner.



With virus-positive mosquitoes, knowing the species is imperative to keeping the public safe. As a District, our mission is to respond quickly and protect our communities. We seek to encompass all aspects of our work, down to the smallest larva, which allows us to make the largest impact.

ACKNOWLEDGEMENTS:

This project would not have been possible without the insights and hard work of the following: Kim Hung, Melissa Snelling, Jacob Tarango, Alex Echenberg, Micheal Esparza, Marc Kensington, Arturo Gutierrez, Diana Ramirez, Rick Ortiz, Gregorio Alvarado, Gerardo Avalos, Christopher Vazquez, Marco Medel, Robert Gaona, Hugo Arcos, and Marisa Kelling.

• Creates an active and fluid map of disease vectors throughout the Coachella Valley.

 Prioritizes treatment zones and delegates technician rollout.

 Provides information needed to run targeted "Door-to-Door" response initiatives.

• Data gathered is used in planning largescale drone, truck, and aerial applications.

• Assists in human case vector-borne disease investigations.



INTRODUCTION:

Unmanned Aircraft System (UAS) applications are becoming more abundant in our rural areas, where mosquito numbers excel in comparison to the urban areas. Drone calibrations are essential as they lay the foundation for efficient resource allocation and response time.

OBJECTIVES:

- Demonstrate proper drone calibration procedures.
- Ensure consistent and accurate product dispersion.
- To ensure proper treatments in order to prevent resource waste, adverse environmental effects, and pesticide resistance.



Hylio AG-230 flying through center of tubs during one of our calibrations.



Hylio AG-230 displayed east of our district where most drone calibrations take place.



Loading product into the Hylio AG-230, getting ready for an application.

For further information, contact lver Romero at the Coachella Valley Mosquito and Vector Control District at iromero@cvmosquito.org

UAS Product Characterization

Iver Romero, Rick Ortiz, Kim Hung, Ph.D, BCE; Alex Echenberg, BCE

PREPARATION:

- Check the weather for the expected calibration date.
- Position drone for product collection.
- Place collection container below the drone's spreader. Adjust spreader parameters in the drone's GCS (Ground Control Station) until
- desired output rate is reached.
- Repeat the collection process three times and average the results.
- Lab team sets up the weather station.
- Tubs are set every three feet over a 200 feet span. Each tub measuring 3.1445 ft².
- Place tubs perpendicular to wind direction.
- Smaller containers are placed inside tubs for product collection.

Application Speed11.31mphApplication Timer2Minutes10Advanced Editing	Equation to get speed of d
Granular Motor Configuration Granular Motor Active Power Level 90 %	$\frac{\left[\frac{\text{output rate/min.}}{\text{target rate/acre}} \left(\frac{43,560}{\text{swath}}\right) 60\right]}{5,280} = \text{Drone's}$
Granular Door Configuration Granular Door Active Power Level 18 % Parameters which allow us to change gate opening, motor power, and	Where 60 is minutes in an hour and 5,280 is feet in a m
application speed. (Precision Vision Drone Application shown)	
<image/>	

Drone shown above is calibrated with spinner on Drone illustrated above is Leading Edge's Precision Vision 35 X





Getting ready to pour collected product from tub into smaller container.



Kim at station preparing to weigh product collected from tubs

Date: Octob






MPH



Kestrel weather station used during calibrations.



Drone is calibrated with spinner off, product collection shows little impact with spinner off. (Hylio AG-230)



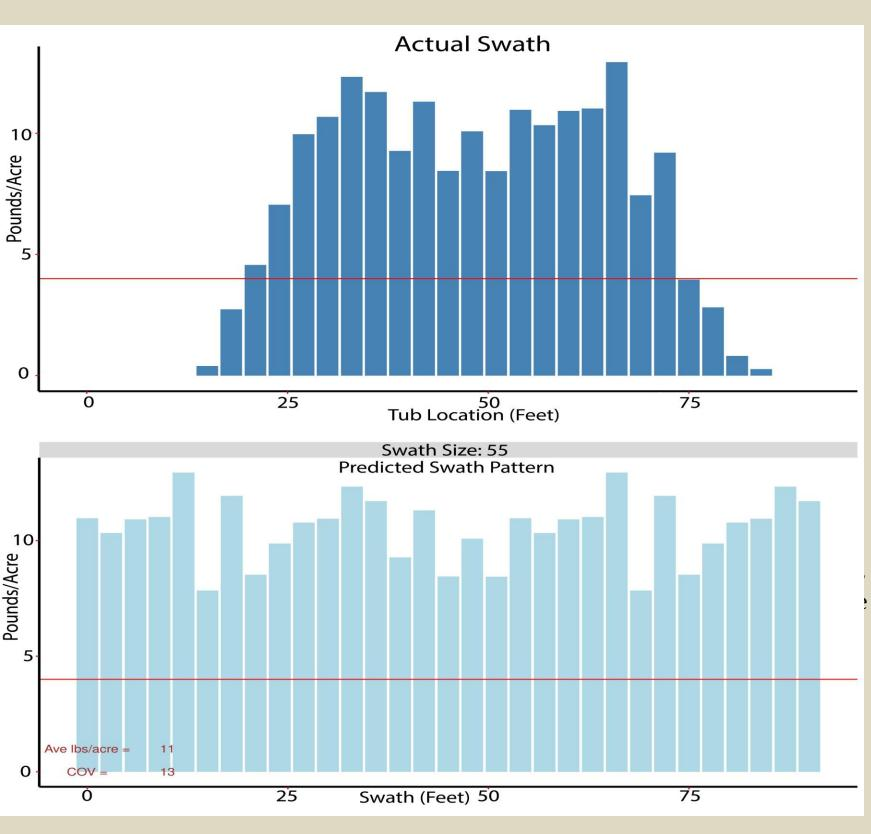
Tubs with product after drone's flight

	_							-	ABUNE)ANCE							Co	lor Scale:	Highest
rthshore		Cx.	Cx. tarsalis		Cx. quinq.		Ps. columb.		Ae. vexans		Cs. inorn		Cx. erythro.		Ae. ae	Ae. aegypti		Other	
ocation	Trap Type	Female	e Male	e Fe	emale	Male	Female	Male	Female	Male	Female	Male	Female	Male	Female	Male	Female	Male	Females
nt/ Ave 71	CO ₂	6,768	3 16				16												6,784
es / Ave 72	CO ₂	1,504	ŀ				16		72										1,592
son/ Ave 70	CO ₂	4,144	4 32						32				16						4,192
ax/ Ave 71	CO ₂	4,992	2																4,992
on's Ranch	CO ₂	1,962	2																1,962
Gordon Ranch	CO ₂	2,730)																2,730
Johnson St.	CO ₂	5456	16		16														5472
ober 15,	, 2024	_	I	h; <i>Gı</i>		o 26 n		to 10+]								Co	lor Sca	0 to 80+
Dber 15, 100°F/Nig DAY/TUE Location	, 2024 ght: 70°F Color So SDAY	cales: [I	0 to a	80+ Cx .	o 26 m quinq. ale Ma	0 0 Ae.	to 10+ aegypti ale Male		columb		vexan nale Ma		s. inorn		e rythro ale Mal	. C	lor Sca Ither	le: 80+
Dber 15, : 100°F/Nig DAY/TUE	, 2024 ght: 70°F Color So SDAY	cales: [3-14 mp Cx. tars a	0 to a	80+ Cx .	quinq.	0 0 Ae.	aegypti ale Male									. C	ther	le: 80+
Dber 15, : 100°F/Nig DAY/TUE Location	, 2024 ght: 70°F Color So SDAY Trap	cales: [3-14 mp Cx. tars a	0 to a	80+ Cx .	quinq.	0 0 Ae.	aegypti ale Male	Fema	le Mal		nale Ma					. C	ther	le: 80+
Dber 15, : 100°F/Nig DAY/TUE	2024 ght: 70°F Color So SDAY Trap	cales: [Type	3-14 mp Cx. tars a	0 to a	80+ Cx .	quinq.	0 0 Ae.	aegypti ale Male	Fema	le Mal	e Fem	nale Ma					. C	ther	le: to 80+ Trap Tot Female
Dber 15, : 100°F/Nig DAY/TUE Location	2024 ght: 70°F Color So SDAY Trap Gra B	cales: [Type] avid] G	3-14 mp Cx. tarsa Female M	0 to a	80+ Cx. Fema	quinq.	0 0 Ae.	aegypti ale Male Agric	Fema	le Mal	e Fem	nale Ma					. C	ther	le: 80+ Trap Tot Female
Dber 15, : 100°F/Nig DAY/TUE Location	2024 ght: 70°F Color So SDAY Trap Gra B	Cales: [Type] avid] GG]	3-14 mp Cx. tarsa Female M 60	0 to a	80+ Cx. Fema	quinq. ale Ma	0 Ae. e Fem	aegypti ale Male Agric	e Fema sulture 1	le Mal	e Fem	nale Ma s					. C	ther	to 80+ Trap Tot Female 0 65
Dber 15, : 100°F/Nig DAY/TUE Location	color So SDAY Gra Gra Gra Gra	cales: Type avid 3G O ₂ avid	3-14 mp <i>Cx. tarsa</i> Female M 60 151 2	0 to a	80+ Cx. Fema 5	quinq.	le Fem	aegypti ale Male Agric Shor	e Fema sulture 1	le Mal	e Fem	nale Ma s					. C	ther	to 80+ Trap Tot Female
Dber 15, : 100°F/Nig DAY/TUE Location	color So SDAY Gra Gra Gra Gra	Cales: [Type] avid] GG]	3-14 mp Cx. tarsa Female M 60	0 to a	80+ Cx. Fema	quinq. ale Ma	0 Ae. e Fem	aegypti ale Male Agric	e Fema sulture 1	le Mal	e Fem	nale Ma s					. C	ther	to 80+ Trap Tot Female 0 65

intensity of red in the cells signifies elevated numbers in their respective areas.

Flight path is drawn and parameter values are uploaded into the GCS. Altitude for calibration is set to 40 feet. Three individual flight passes are performed. After each pass, product is collected, weighed, and averaged out.

per acre.



METHODS:

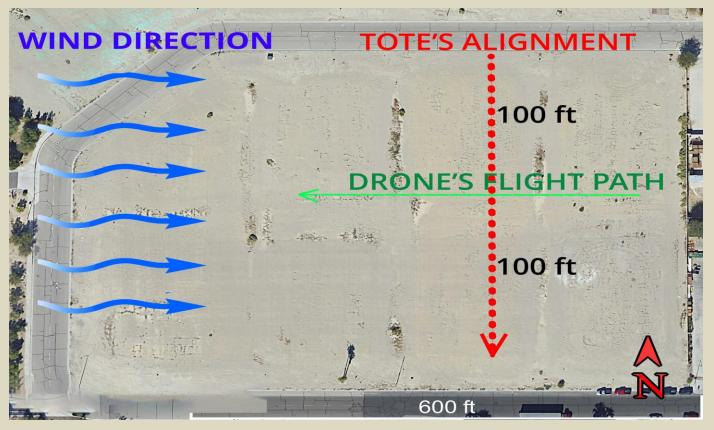


Illustration showing drones flight path in correlation with wind direction. (Green arrow also indicates how flight path is drawn in GCS)

RESULTS:

Once results are averaged, values are inputted into the Valent Drone

Calculator, which converts the values into a graph and shows our predicted swath along with the average pounds

Large granule (5/8 mesh) calibration results, with swath of 55 and average lbs/acre of 11 (Using Valent's Drone Calculator). Bottom graph is the predicted swath and graph above is the actual swath pattern.

ACKNOWLEDGEMENTS:

Jacob Tarango & Valent Bioscience for drone calculator



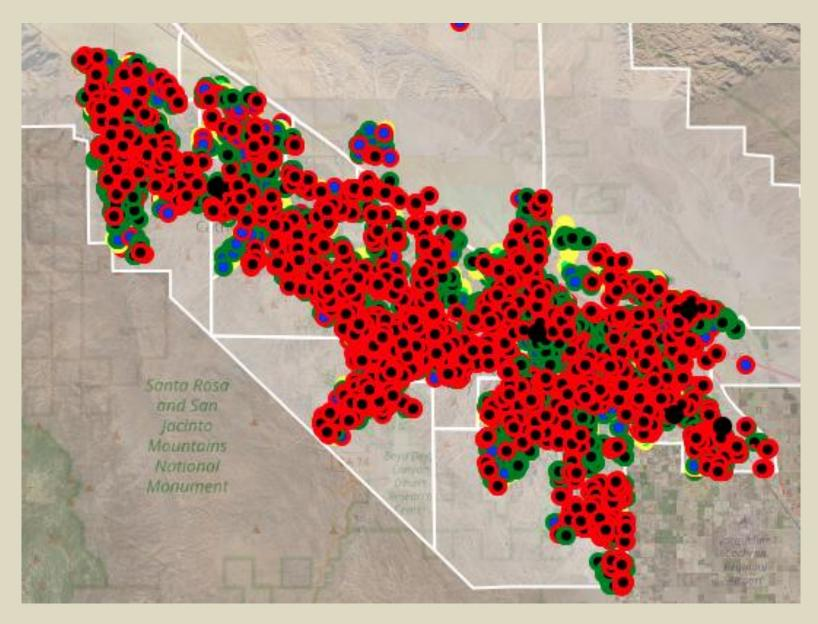
Optimizing Urban mosquito work: A mapping system for efficient mosquito source management in the Coachella Valley Jeff Rushing, Field Supervisor; Salvador Becerra, Field Supervisor; Antonio Molina, Field Supervisor; Gregorio Alvarado, **Operations Manager; Edward Prendez, Information Technology Manager, Marko Petrovic, IT/GIS Specialist**

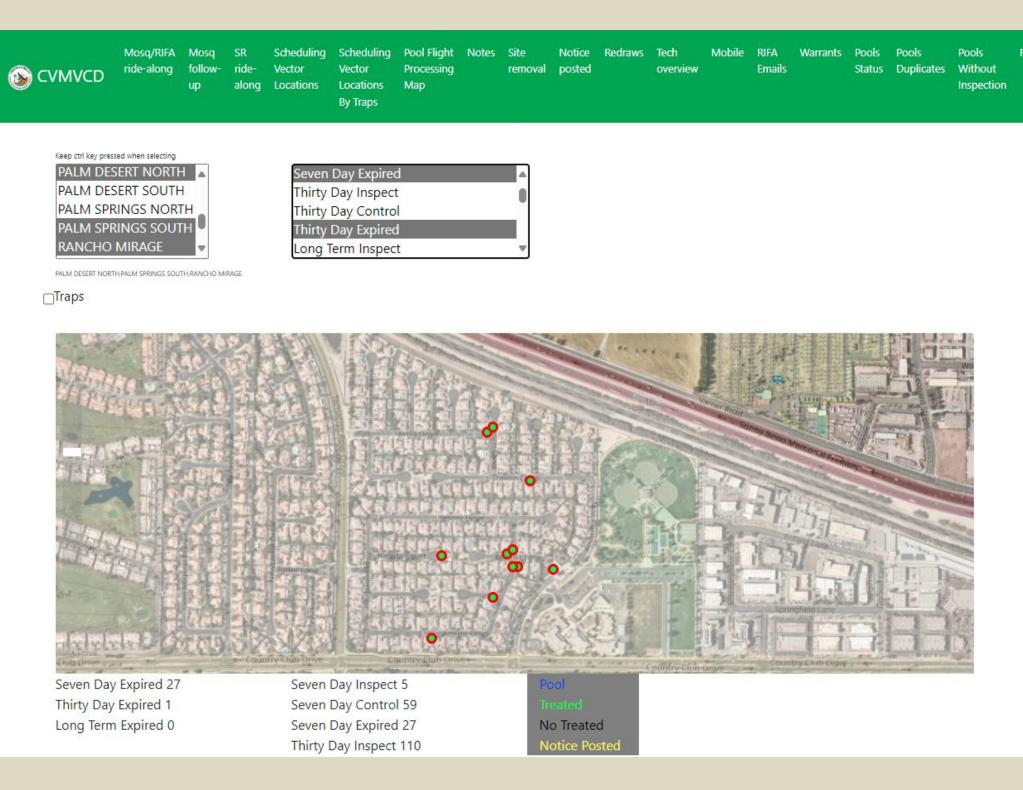
Abstract

Historically, urban mosquito work has been divided into zones, each overseen by a technician responsible for maintaining sites mapped in a Geographic Information System (GIS). The system allowed technicians to record and review actions at each source site, with the "History" feature displaying past entries. In zones with hundreds of mosquito source sites, tracking the residual effectiveness of chemical treatments became difficult. Manually reviewing source site histories was time consuming, making it challenging to prioritize follow-up efforts. To address these challenges, district personnel developed a mapping system. This system applies logic based on chemical types and expected residual durations, automatically flagging source sites where treatments have expired. Supervisors can toggle mapping layers to display source sites by category, allowing for efficient identification of those needing attention. The system enhances the ability to assign daily follow-up tasks to Field Technicians, improving operational efficiency and ensuring timely source site management across large urban zones.

Map facts

The Coachella Valley is divided into 13 urban zones across 9 cities. Technicians can be assigned to individual cities or groups of cities. From there, selections can be made from 24 categories, either individually or in combination.





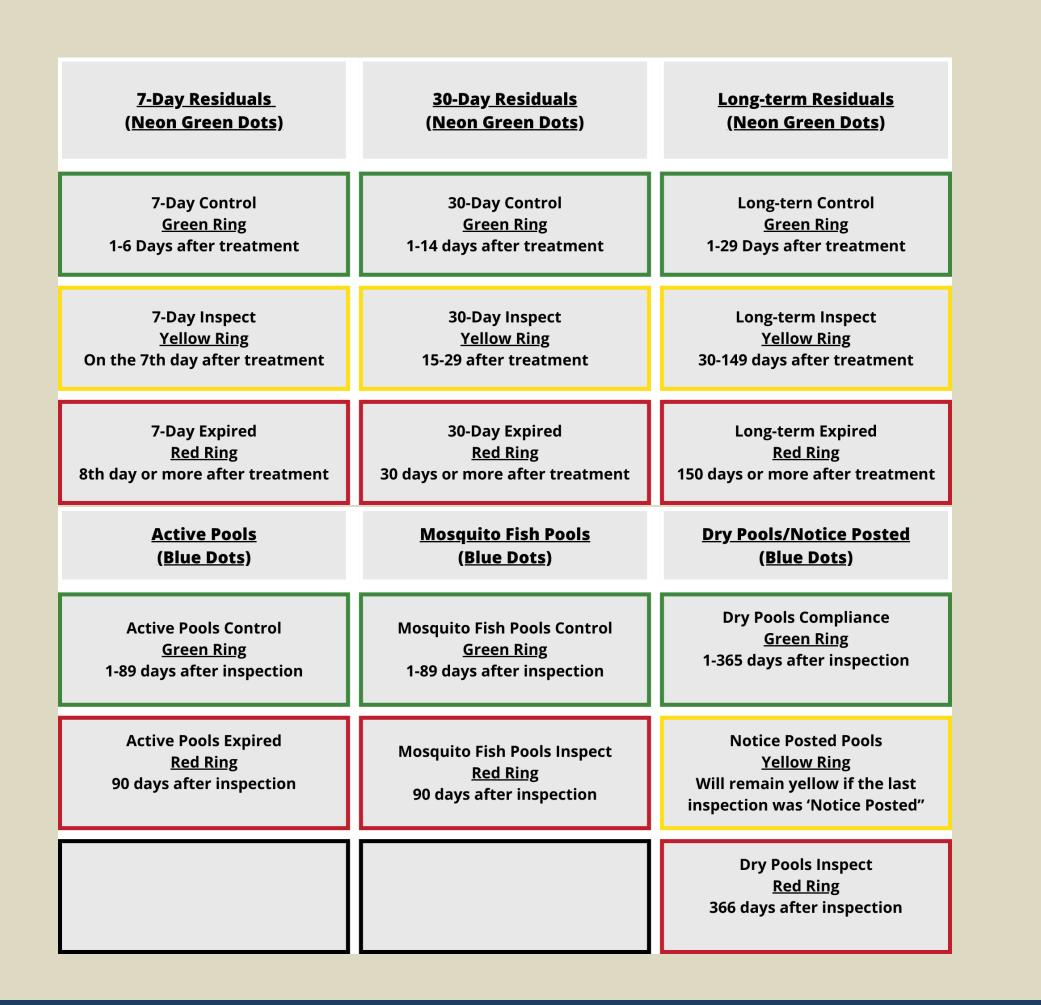
Scheduling Map

Visible are source sites due for follow-up inspections based on 7-day, 30-day, and long-term residuals expectations. Clicking on a source site reveals sub-habitat categories and inspection and treatment entry history.

Color Coding

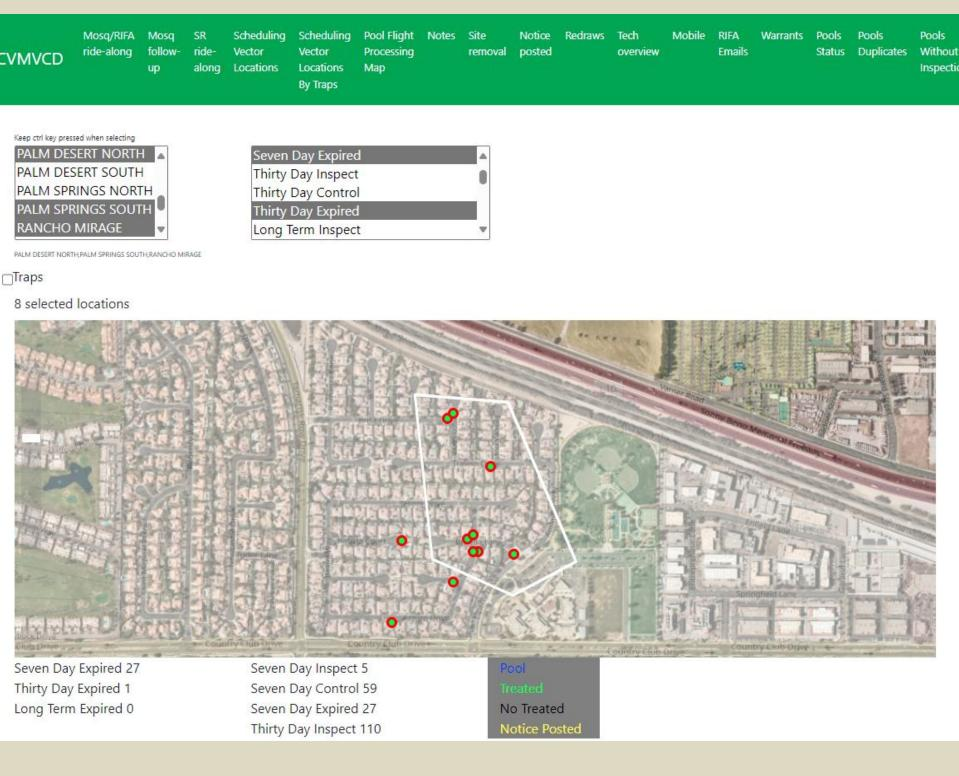
The system uses color coding to indicate source site status. Neon green dots denote sites were treated during the last visit, with rings around the dots indicating the time elapsed since treatment. Red rings indicate that the treatment has exceeded its residual period.

Neglected swimming pools are identified by blue dots.



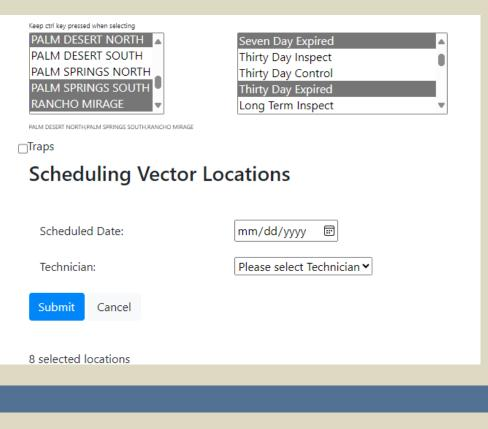
After technicians inspect and/or treat source sites, they submit them as "Complete." The corresponding source site points are instantly removed from their map, leaving only the source sites still needing inspection visible. Supervisors can monitor the progress of technicians individually, by supervisor group, or all at once on their "Work Assigned Map." A "C" indicates sites with completed entries.

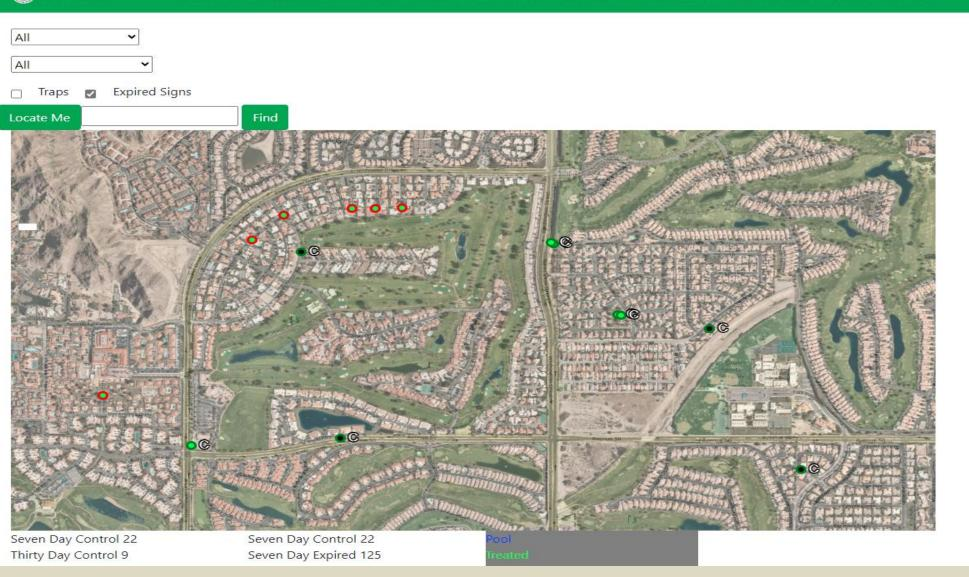
For further information, contact Jeff Rushing at the Coachella Valley Mosquito and Vector Control District at jrushing@cvmosquito.org.



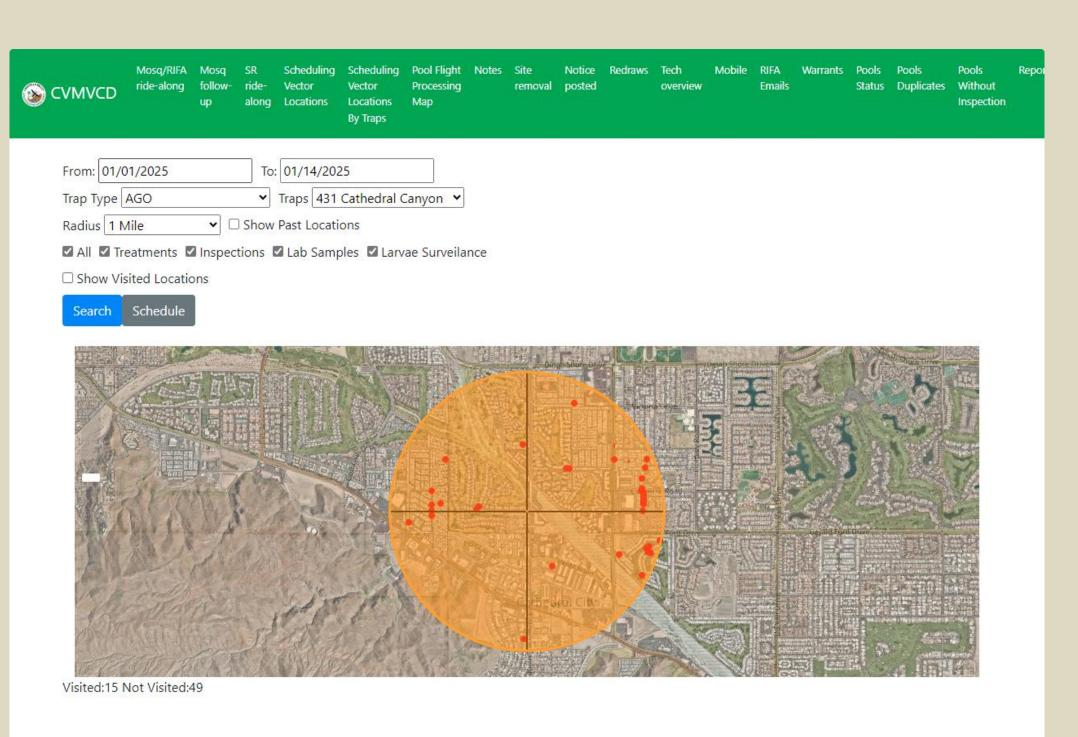
Scheduling Sources for Inspection

Assignments are scheduled at the end of each prior day. Source sites are selected and assigned by surrounding with a polygon using the mouse and ctrl key. Next a date and a technician's name are selected from a dropdown menu.





Maps are live



When there are high trap counts, or there is virus activity, enhanced surveillance work can be scheduled using a trap buffer. Technicians see the same assigned source sites on their map, but they are further directed as to which areas to work.

- Technicians gain experience in more zones. • Prioritization of special areas of breeding
- concern.
- areas. personnel.
- Partitioning of source sites for enhanced surveillance

Enhanced Surveillance

Summary

Advantages

- The ability to quickly identify source site status simplifies scheduling of work. • Enhanced ability to assign and prioritize daily work.
- Efficient daily activity of technicians.
- Quick and accurate response to high
- mosquito trap counts or virus activity.

Current Challenges

- Less familiarity by technicians of specific
- Customer relations (e.g., neglected pool properties).
- Technician initiated collaboration with city
- Discovery of new source sites.
- Scheduling follow-ups for neglected pools.



Control efforts in agriculture areas in the Coachella Valley Michael Chylik, Vector Control Technician II; Salvador Becerra, Field Supervisor; Antonio Molina, Field Supervisor; Gregorio Alvarado, Operations Manager

ABSTRACT: Agriculture in the Coachella Valley is the second largest industry in the local economy. The region's soil, landscape, favorable climate, and access to water from the Colorado River allow over 100 different crops to thrive. Scheduled flooding events during crop production and irrigation of fields and pastures are frequent in this area. This flooding can lead to an increase in mosquito activity from species such as Psorophora columbiae, Culex tarsalis, and Aedes vexans, which are all significant pests and can be a public health risk and nuisance to agriculture workers and residents of nearby communities. To address this issue, the Coachella Valley Mosquito and Vector Control District's objectives are to maintain mosquito populations at levels that do not become a nuisance or a public health problem. In this poster we will discuss effective communication between caretakers and technicians, as well as selecting the proper control products and application equipment, for navigating various types of terrain that require off-road equipment.



ATV

- Can be used for inspections or have an attached herd spreader for granular treatments.
- Only 1 tech needed to inspect and control.



Argo

- One driver, one applicator using Maruyama
- Has ability to go in water, through thick mud and dense vegetation



UTV

- One driver, one applicator using power sprayer
- Can be used for inspections or treatments, can take technicians to sites difficult for trucks to access

Date Fields: When we arrive at date fields, we inspect and collect larval samples while also surveying how much water is present so we know how much will need to be treated. We will often collect samples the afternoon prior to the treatment day so that we know exactly how much product we will need, and whether we will need off road equipment or just our Maruyamas.

Okra: These fields are often on large plots of agricultural land and always have standing water in the top or bottom of the blocks of okra. Upon arriving, we check to see how much water is present and where it is standing. If it is only between rows, we walk down the length of a row and use a Maruyama to treat as many rows as the swath will cover with each pass. When trenches are present, we utilize the Argo and apply product to the trenches and into the sections of rows closest to the dead-end where water settles.

Vineyards: Most vineyards use drip irrigation and some use sprinklers. There will be periodic puddles of water that breed within rows of vineyards. This presents a more tedious strategy, as you need to identify each row holding puddles of water and find the individual puddles that are breeding. Due to height and width restrictions in some fields, it is difficult to use off road equipment to speed up the process, so most inspections and treatments are done on foot.


Moringa Fields: Moringa tree fields are another problematic agriculture habitat to treat due to flooding similar to date fields. Long rows with thick mud and water make these fields a favored habitat for Psorophora columbiae. In the summer, these fields get watered on a bi-weekly basis. The rows are a decent width, so an Argo can be used to save time and wear on the body during the harsh heat of the summer.

For further information, contact Michael Chylik at the Coachella Valley Mosquito and Vector Control District at MChylik@cvmosquito.org.



Date Fields

- Argo, ATV, and UTV can be used here. Argo works best for treatments.
- Terrain has thick mud and typically will have 1-2 ft of water after flood.
- Psorophora columbiae and Aedes vexans are dominant in the summer, *Culex tarsalis* breed here year-round.
- Argo treatment can cover about 20 acres in a day.
- Flood water irrigation is most common. Some fields use drip irrigation.
- Many fields are organic, so we use OMRI listed products such as Natular G30 and Vectomax FG.



- water.
- time.
- supply.

Strategic Planning

Okra • Argo and UTV can be used.

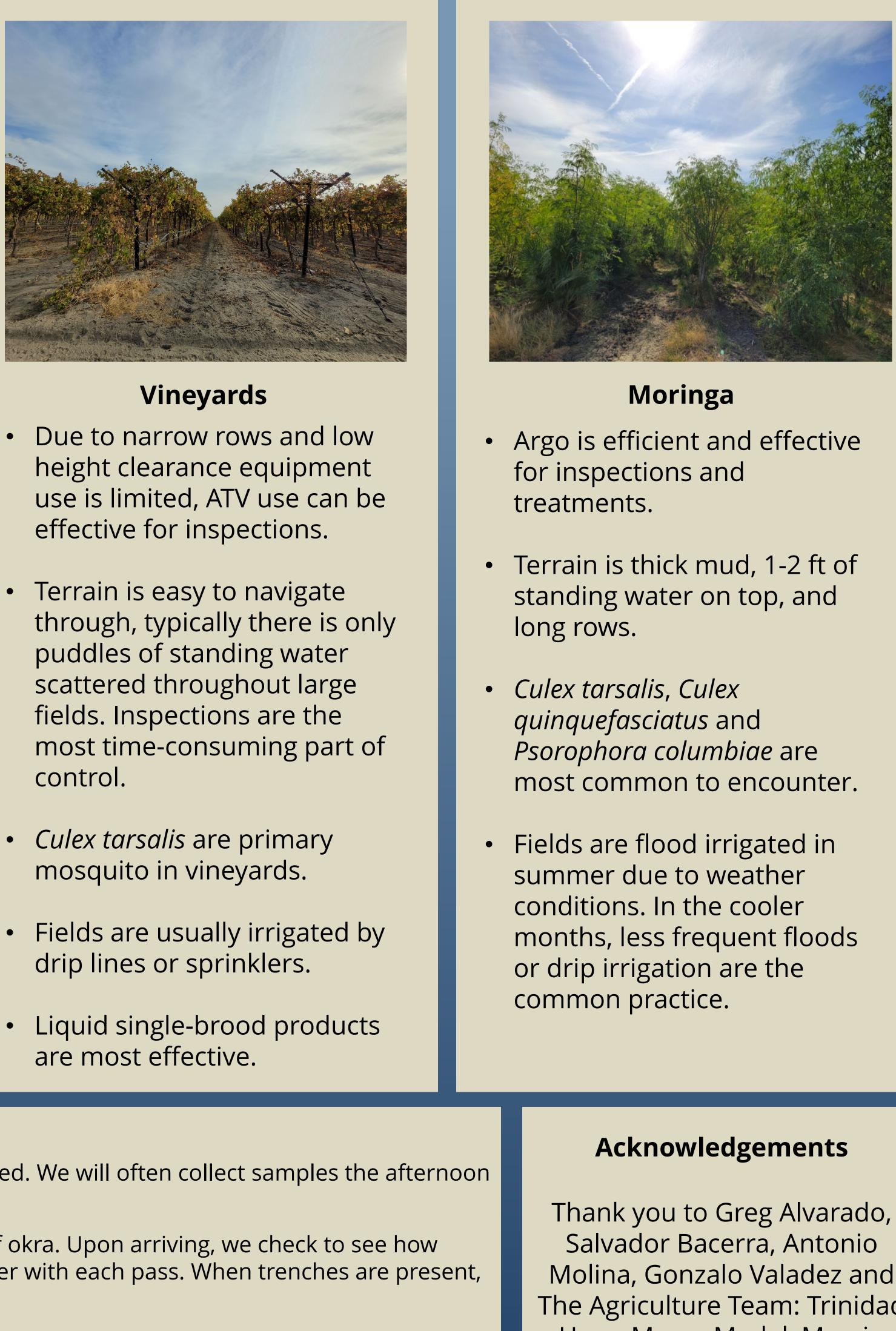
Some fields hold water only inbetween rows, others dig trenches at bottom of row blocks to divert

Okra requires constant water supply, often leading to fresh standing water for months at a

Culex tarsalis is primary breeder due to constant fresh water

Okra can grow tall, some plants growing up to 6 ft or more.

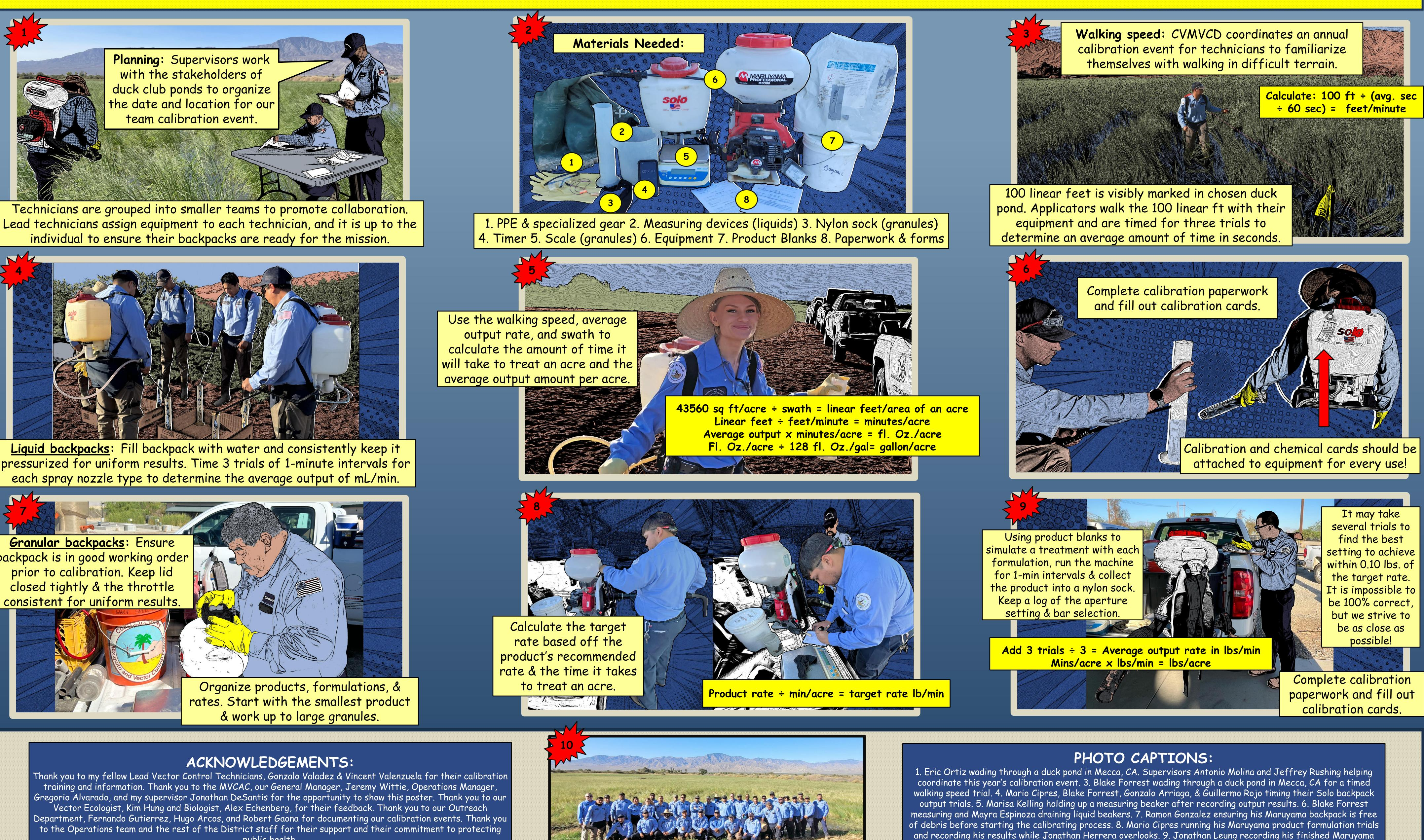
Single-brood larvicides work best due to incoming water supply.



Molina, Gonzalo Valadez and The Agriculture Team: Trinidad Haro, Marco Medel, Marvin Alvarez, and Christopher Vasquez for all your help this season, and for the great work that you do.



ABSTRACT: The Coachella Valley Mosquito and Vector Control District's (CVMVCD) mission of vector-borne diseases. The Coachella Valley provides various habitats for mosquitoes, including agricultural runoff, catch basins, duck clubs, drywells, and swimming pools. Our calibration practices allow us to protect humans, livestock, pets, wildlife, crops, and the environment by ensuring safe and accurate applications of pesticides. Application equipment calibration is a legal requirement and is done biannually. It is crucial for the success or failure of a pesticide treatment. Therefore, every time a vector control technician applies a pesticide, steps must be taken to ensure the correct amount of pesticide is applied. At the District, we calibrate urban equipment in the spring and equipment used for large, rural applications in the fall. The Operations department organizes a team event where all technicians use duck club ponds to establish accurate walking speeds during fall calibration. In this poster, I will explain why we calibrate, the principles of calibration, and the coordination involved in calibrating operations equipment.



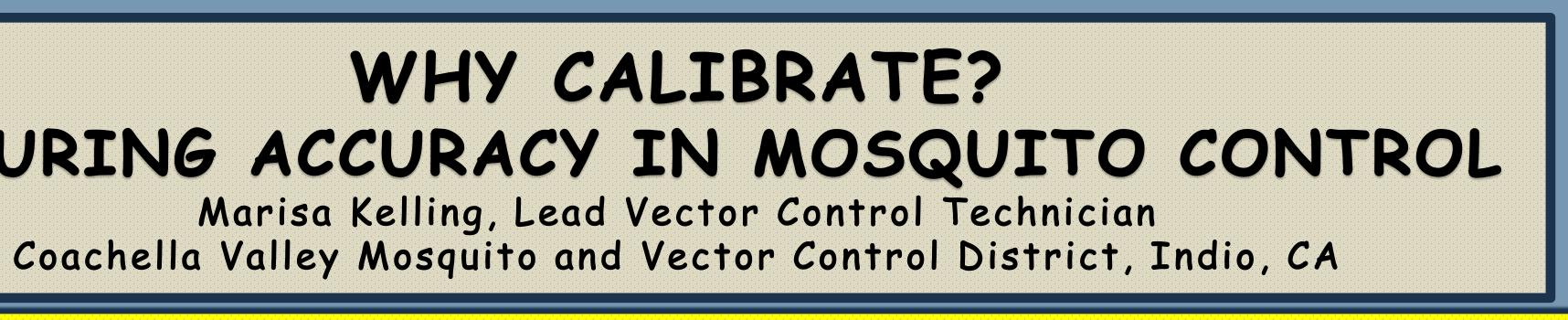


backpack is in good working order consistent for uniform results.

public health.

WHY CALIBRATE? ENSURING ACCURACY IN MOSQUITO CONTROL Marisa Kelling, Lead Vector Control Technician

For further information, contact Marisa Kelling at the Coachella Valley Mosquito and Vector Control District at mkelling@cvmosquito.org



results. 10. OPS department group photo in Mecca, CA.

